Ottawa County GIS Existing Customer Survey (2015)

Summary of Survey Results

Ottawa County GIS Data

- 98% of respondents are Very Satisfied or Satisfied with GIS data
- Nearly 95% of respondents are Very Satisfied or Satisfied with the Cost of GIS Data
- Survey respondents provided several ideas for New GIS Data Layers:
 - Municipal water/sewer lines
 - Easements
 - Property sales data (e.g. sales of residential, commercial, agricultural property)
 - Mental health data layer

Specialized Mapping Applications

- Over 95% of respondents report the Specialized Mapping Applications (i.e. applications that require a username and password) to be *Very Important* or *Important* to accomplishing their daily work
- 100% of respondents are *Very Satisfied* or *Satisfied* with the Specialized Mapping Applications
- 100% of respondents are Very Satisfied or Satisfied with the Cost of Specialized Mapping Applications
- Survey respondents provided several ideas for *New Specialized Mapping Applications*:
 - Traffic Application (e.g. traffic stops and traffic crash data)
 - Public Assets Application (e.g. street lights, banner poles, water and sewer)

GIS Training

- 44% of respondents are *interested in learning more* about how to use GIS data and/or Mapping Applications, including the following:
 - What products are available or are in development
 - How to use the products that are available
 - How to use new products or enhancement to existing products

GIS Support Services

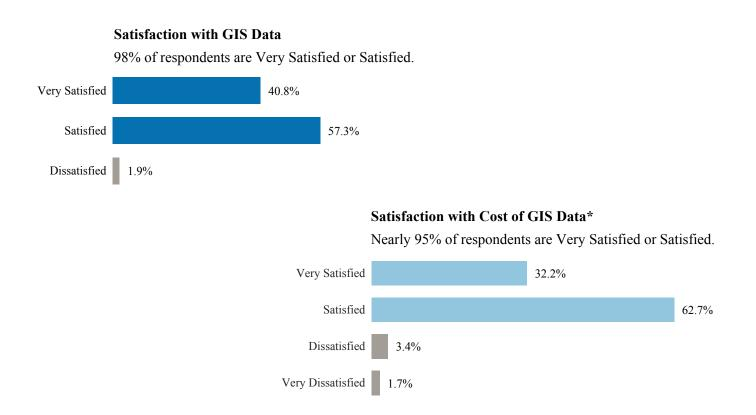
- 100% of respondents are *Very Satisfied* or *Satisfied* with GIS Support Services. Survey respondents provided the following positive feedback:
 - GIS Department staff helpful and professional
 - The GIS Department does a great job developing and updating products

162 Survey Responses Obtained (30.2% response rate)

Responses to the Existing Customer Survey were obtained through email requests sent to existing customers of Ottawa County GIS (i.e. county employees and employees of partner agencies and local units of government).

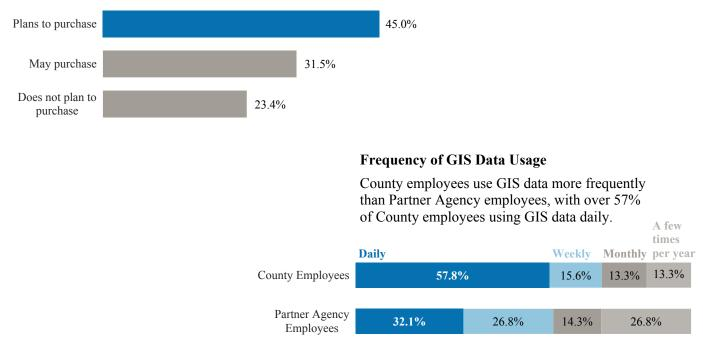
The survey responses are presented in aggregate, unless there is a significant difference between the responses provided by county employees and partner agency employees.

GIS Data



Future Purchase of GIS Data*

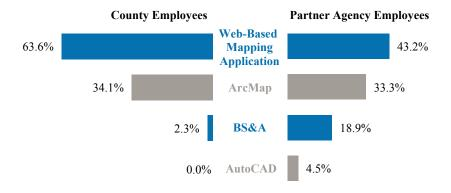
45% of respondents plan to purchase GIS data.



* Since County employees do not pay for GIS data, these questions were only asked of Partner Local Unit and Agency employees.

Software Used to Access GIS Data

County employees and Partner Agency employees differ with respect to the type of software used to access GIS data.



Specialized Mapping Applications

Use of Specialized Mapping Applications

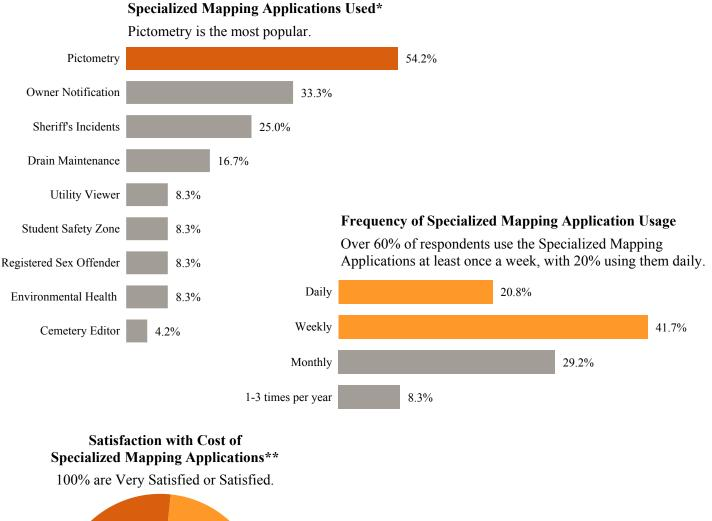
Specialized Mapping Applications Approximately 15% of respondents use a Specialized Mapping Application. 100% are Very Satisfied or Satisfied. Uses Very Application satisfied (14.9%) (45.8%) Does Not Use Application Satisfied (85.1%) (54.2%)

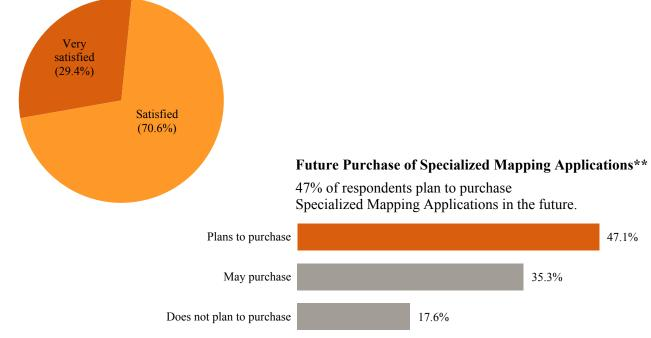
Importance of Specialized Mapping Applications

Over 95% of respondents report the Specialized Mapping Applications to be *Very Important* or *Important* to accomplishing their daily work.

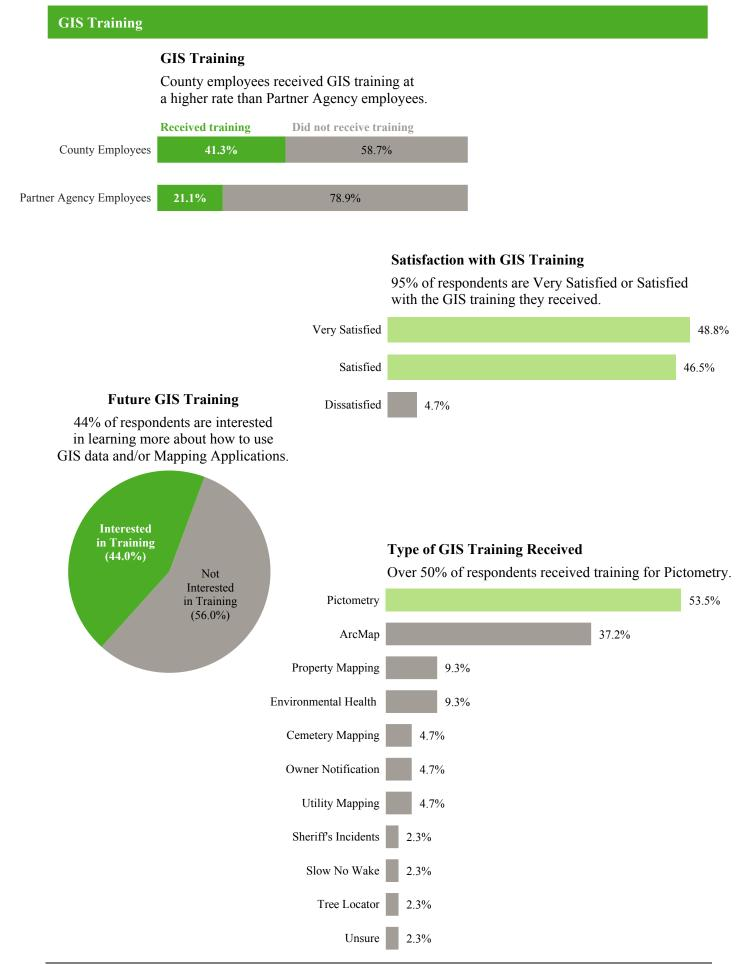


Satisfaction with



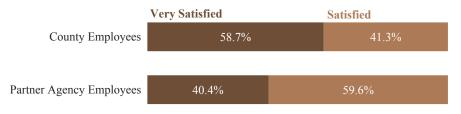


- * Survey respondents were asked to select all of the applications that they use.
- ** Since County employees do not pay to access the Specialized Mapping Applications, these questions were only asked of Partner Local Unit and Agency employees.

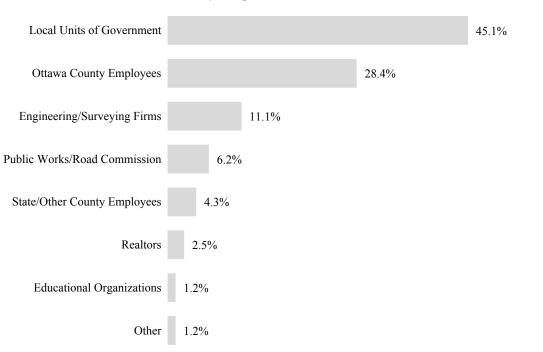


Satisfaction with GIS Support Services

100% of respondents are Very Satisfied or Satisfied. A higher percent of County employees are Very Satisfied compared to Partner Agency employees.



Survey Respondents



Survey Respondents